

10th SOCIAL STUDIES - WORKSHEETS by Rambabu Sunkari

CHAPTER

4

Climate of India

WORK SHEET-1

Question & Answers

Answer the following Questions.

1/2 Mark Questions

- 1. Consider the following statements.
 - i. Hill areas have low temperatures than plateau regions.
 - ii. Coastal areas have extreme temperatures in summer.Which of the above statement is correct.
 - A. (i) Only these
- B. (ii) only
- C. Both (i) and (ii) D. None of the

2. Find out the odd one.

Chennai, Leh, Trivandrum, Vishakhapatnam

- 3. Expand AGW.
- 4. Based on the relationship between the information in the first pair, complete the second pair.

Loo: Summer :: October Heat : ?

5. Find out the odd one.

Aswayuja, Sharad, Phalguna, Vaishaka

6. Based on the relationship between the information in the first pair, complete the second pair.

Margashira-Pushya: Hemanta :: Sravana- Bhadra : ?

- 7. During the last few years many glaciers have melted in Himalayas. This statement example of weather or climate?
- 8. Western disturbances took place during which season?
- 9. Trade means?
- 10. Arrange the following places based on its location from east to west. Jaipur, Chennai, Leh, Calcutta

1 Mark Questions

- 11. What is Global warming?
- 12. What is climate change?
- 13. What are the elements of climate?
- 14. What is climograph?
- 15. Expand IPCC?
- 16. What is deforestation?



10th SOCIAL STUDIES – WORKSHEETS by Rambabu Sunkari

CHAPTER

Climate of India

WORK SHEET-2

Question & Answers

Answer the following Questions.

2 Mark Questions

- 1. Write a short note on factors influencing climatic variations in hilly areas and
- 2. What are the disagreements between developed and developing countries about AGW?

4 Mark Questions

- 3. What are the influences of climate change on India?
- 4. How are human activities contributing to global warming? Give suggestions to reduce global warming?
- 5. Describe India's climate controls.





10th SOCIAL STUDIES – WORKSHEETS by Rambabu Sunkari

CHAPTER

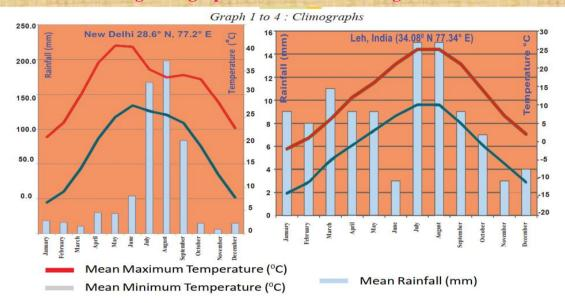
4

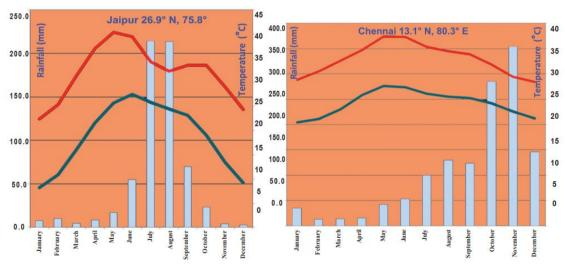
Climate of India

WORK SHEET-3

Information Skill

1. Read the following climographs and fill the following table.





Place	Relief region	Range of minimum temperature, during the year	(1 1 (1	month and the
Jaipur				
Leh				
New Delhi				
Chennai				

Range of Temprature: From highest value to lowest value



10th SOCIAL STUDIES – WORKSHEETS by Rambabu Sunkari

CHAPTER

4

Climate of India

WORK SHEET-3

Information Skill

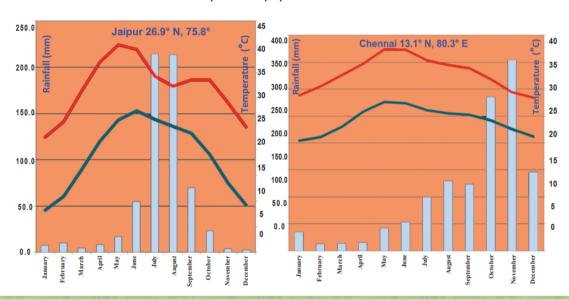
2. Read the following climographs and answer the below questions.

Mean Maximum Temperature (°C)

Mean Minimum Temperature (°C)

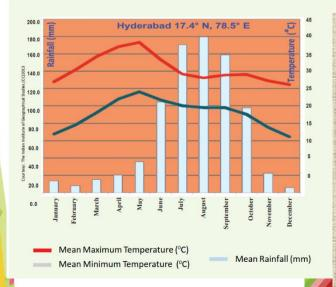
N

Mean Rainfall (mm)



- a) Which are the hottest months in Jaipur?
- b) Which month receives high rainfall in Chennai?
- c) What is the difference in receiving rainfall between Chennai and Jaipur?
- d) Why, Chennai recorded similar temperatures throughout the year?

3. Read the following climographs and answer the below questions.



- a) Which month received highest rainfall?
- b) Which months experience highest and lowest temperature?
- c) Why is the maximum amount of rainfall between June and October?
- d) Why is the temperature high between March and May?
- e) Identify relief conditions causing variation in temperature and rainfall.



10th SOCIAL STUDIES – WORKSHEETS by Rambabu Sunkari

CHAPTER

Climate of India

WORK SHEET-4

Map Pointing

3. Point out the following points in India Map.



- Leh 1.
- Jaipur 2.
- Capital city of Tamilinadu 3. (Chennai)
- New Delhi 4.
- 5. Gulmarg
- Shimla 6.
- Nainital 7.
- Hyderabad 8.

- 9. Kodaikanal
- 10. Ooty (Udagamandalam)
- 11. The state which gets high rainfall through North- East monsoons (Tamilnadu)
- 12. The coast which gets high rainfall through North- East monsoons Koramandal Coast
- 13.(The state where monsoons enter into India (Kerala)
- 14. The coast where monsoons enter into India (Malabar Coast)



CHAPTER

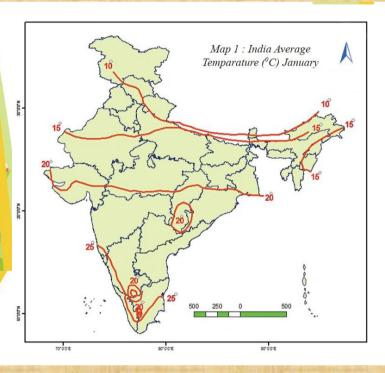
4

Climate of India

WORK SHEET-4

Map Reading

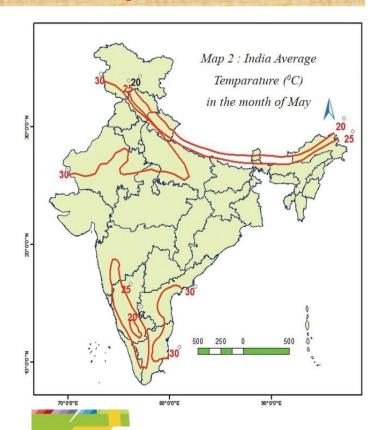
4. Read the following map and answer the below questions.



- i. Name any two which were rocorded 10 degress c.?
- ii. Why 20 degrees Cen.circles formed near25 degrees Cen.temperature areas?

5. Read the following map and answer the below questions.

- i. Name any two which were rocorded 30 degress c.?
- ii. Why in some states have low temperatures even in summer?





10th SOCIAL STUDIES – WORKSHEETS by Rambabu Sunkari

CHAPTER

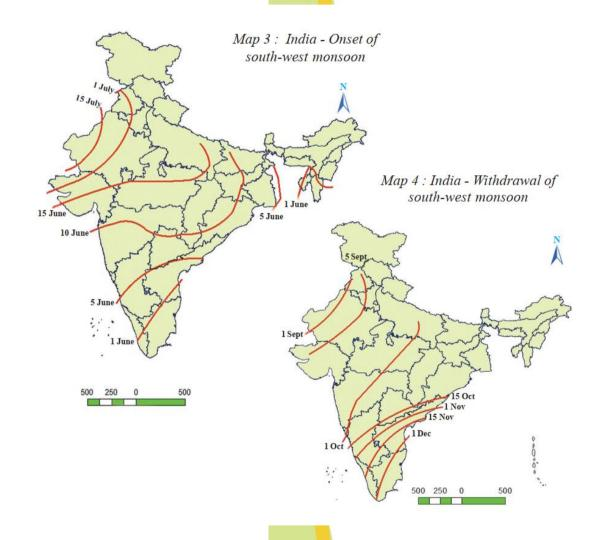
Climate of India

WORK SHEET-4

ii.

Map Reading

6. Read the following map and answer the below questions.



- South-West monsoons enters first in which state?
- When, South-West monsoon reaches Rajasthan? i.

